

WHAT3WORDS

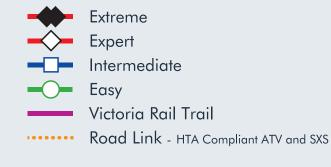
What3words has given every 10x10 sqft a unique combination of three words. When on the trails, it's the best way to find and share your exact location. The app is free.

- EMERGENCIES (911) Recoveries (Trillium Off-Road
- Recovery)
- maintenance issues · Meet up with friends on the trail

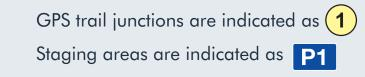
Inform KATVA/KORMA of trail

DOWNLOAD THE APP TO YOUR SMART PHONE

ATV TRAILS



GPS



N44 37.428 W78 42.957 VRT N & 3rd Concession Rd N44 40.424 W78 41.858 Burnt River FD VRT N & 10 N44 41.843 W78 41.467 VRT N & Pinery Rd N44 42.433 W78 41.357 N44 42.895 W78 41.259 VRT N & 12 VRT N & 82 N44 43.047 W78 41.295 VRT N & 11th Concession Rd N44 44.279 W78 40.223 Cr-121 & Cr-503 N44 46.895 W78 39.080 N44 47.582 W78 39.525 N44 43 947 W78 41 612 Trails 11 & 31 N44 43.403 W78 41.770 Trails 31 & 81 & 82 N44 43.222 W78 42.212 N44 43.870 W78 42.019 Trails 10 & 11 Trails 99 & 96 N44 45.934 W78 44.087 Trail 99 & Buller Rd N44 45.907 W78 46.417 Trail 96 & Davis Lake Rd N44 48.209 W78 43.761 VRT C Trailhead (@Murray St) N44 31.820 W78 44.310 VRT S Trailhead (@Logie St) N44 20.920 W78 43.440 N44 09.778 W78 32.210 N44 43.352 W78 41.239 VRT N & 35 N N44 43.663 W78 40.950 Trail 13 & Pinery Rd N44 42.401 W78 41.503 N44 42.360 W78 41.707 Trail 12 & Pinery Rd N44 42.165 W78 41.978 Trails 10 & 72 N Trails 10 & 72 S N44 42.096 W78 41.752 N44 46.483 W78 44.027 Trail 96 and BOG BYPASS S Trail 96 and BOG BYPASS N N44 46.972 W78 43.587 Trail 37 & Northline Rd N44 38.382 W78 45.419 Trails 37 & 38 N44 38.684 W78 44.069 N44 38.985 W78 42.770 Trail 37 & VRT N Trail 38 & 6th Concession N44 39.400 W78 44.391

N44 39.705 W78 43.064 Trail 39 & Shuttleworth Rd & 6th Concession N44 40.592 W78 42.549 Trail 39 & Hillside Dr N44 46.970 W78 38.825 N44 42.648 W78 41.453 Trails 12 & 13 Trails 13 & 17 N44 42.471 W78 41.423 Trails 12 & 17 N44 42.392 W78 41.722 N44 42.417 W78 41.729 Trails 12 & 70 Trails 10 & 70 & 71 N N44 42.613 W78 42.196 Trails 10 & 80 N N44 42.633 W78 42.290 N44 42.403 W78 42.208 Trails 10 & 80 S Trails 10 & 71 S N44. 42.417 W78 42.157 N44 42.450 W78 42.101 Trails 10 & 17 & P2 Access N44 42.256 W78 41.841 Trails 10 & P2 Access

N44 35.844 W78 43.348 P1 VRT N, Superior Rd P2 93 Pinery Rd N44 42.309 W78 41.949 N44 44.172 W78 40.672 P4 4370 Monck Rd. N44 45.235 W78 42.732 VRT N, Austin Sawmill Heritage Park N44 46.936 W78 39.160 N44 24.016 W78 45.569 VRT C, Ken Reid Conservation Area P8* VRT S & Goldenmile Rd N44 19.991 W78 42.403 P9* VRT S, Ski Hill Rd & Hwy7 N44 10.960 W78 33.986

* LIMITED PARKING. DO NOT BLOCK ROADS, DRIVEWAYS or OTHERS

LINDSAY



KAWARTHA LAKES

katva.ca



Box 21, Lindsay ON K9V 4R8

705-328-4482 **katva.ca**

This map is the property of Kawartha ATV Association and may not be reproduced in any way without written

permission of KATVA.

ALL PASSENGERS

OF 8 YEARS OF **AGE ON ALL ROADS** AND ALL TRAILS.

Balsam Lake

BALSAM

LAKE

• Glenarm • • •

SXS ARE NOT

GLENARM RD /

COUNTY RD 8.

SOUTH OF

Janetville •

PERMITTED ON ANY

Kenrei Park

P7

TRAILS OR ROADS

Provincial Park

MUST BE A

MINIMUM

STAY ON TRAILS AT ALL TIMES. YOU MUST HAVE A KATVA PERMIT TO RIDE. ATVS, UTVS AND SXS ARE ALLOWED ON

ROAD RULES

OF KAWARTHA LAKES. **ALL PASSENGERS MUST BE A MINIMUM** OF 8 YEARS OF AGE ON ALL ROADS AND ALL TRAILS.

SOME ROADS WITHIN THE MUNICIPALITY

TRAILS OPEN MAY 1 - NOV 30 THERE MAY BE EXCEPTIONS DUE TO WEATHER,

CHECK KATVA.CA TO CONFIRM TRAIL CONDITIONS.

HEAD

LAKE

Queen Elizabeth II

Wildlands Provincial Park COMSERVAT

Coboconk

CAMERON

LAKE

Norland

SHADOW

FOUR MILE LAKE

LAKE

121

WHEN TRAVELING

USE DESIGNATED

ROAD ROUTES ONLY

FOLLOW ROAD SIGNS.

ON ROADS,

STURGEON LAKE

ATVS MUST FOLLOW THE DESIGNATED **ROAD ROUTES ONLY**

- SEE INSERT. SXS ARE

P9

Kilometres

Bethany

NOT PERMITTED ON

ANY STREETS OR ROADS IN LINDSAY.

36

Lindsay

VRT

S

ATVS MUST FOLLOW THE

DESIGNATED

ROAD ROUTES ONLY WHEN TRAVELING

OFF THE TRAILS.

SXS AND DIRT BIKES ARE NOT PERMITTED ON ANY ROADS OR TRAILS IN THIS AREA.

35

P8

Fenelon Falls

PLEASE OBEY THE **MAXIMUM SPEED LIMITS POSTED ON TRAILS.**

09

LOG CHATEAU PARK

Bury's Green Rd

SUPERIOR STAGING AREA

24


Omemee

P2

FENELON FALLS.

FENELON FALLS.

(11) P3



To HALIBURTON via HATVA Trails

Kinmount

Dutch Line Rd

Galway Rd

Crystal Lake Rd

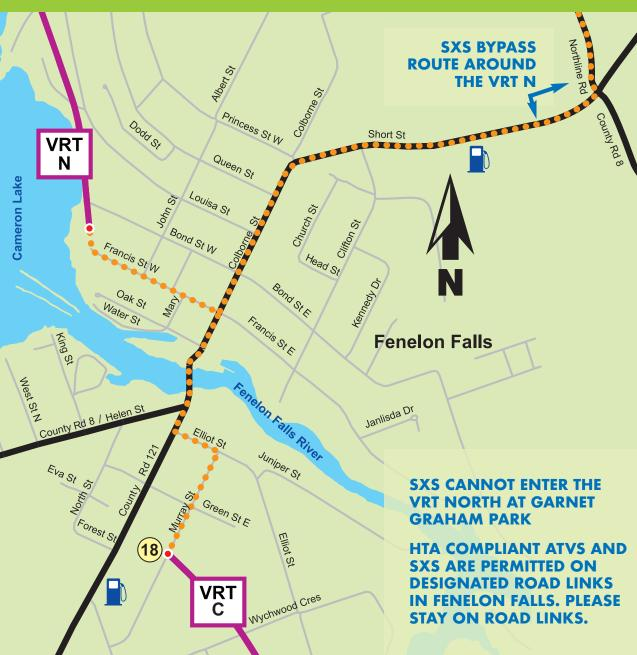
121

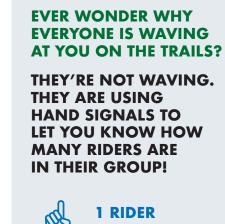
9th Concession

TRAIL 96 & 99 Trails Closed Dec 1 to Jun 1 Davis Lake Rd Buller Rd **Davis** Lake

KINMOUNT **HALIBURTON RAIL TRAIL** Boundary Kinmoun

























PETERBOROUGH 1300 Highway 7 East 844-291-6330

INNISFIL

888-656-8680

1982 Commerce Park Dr

